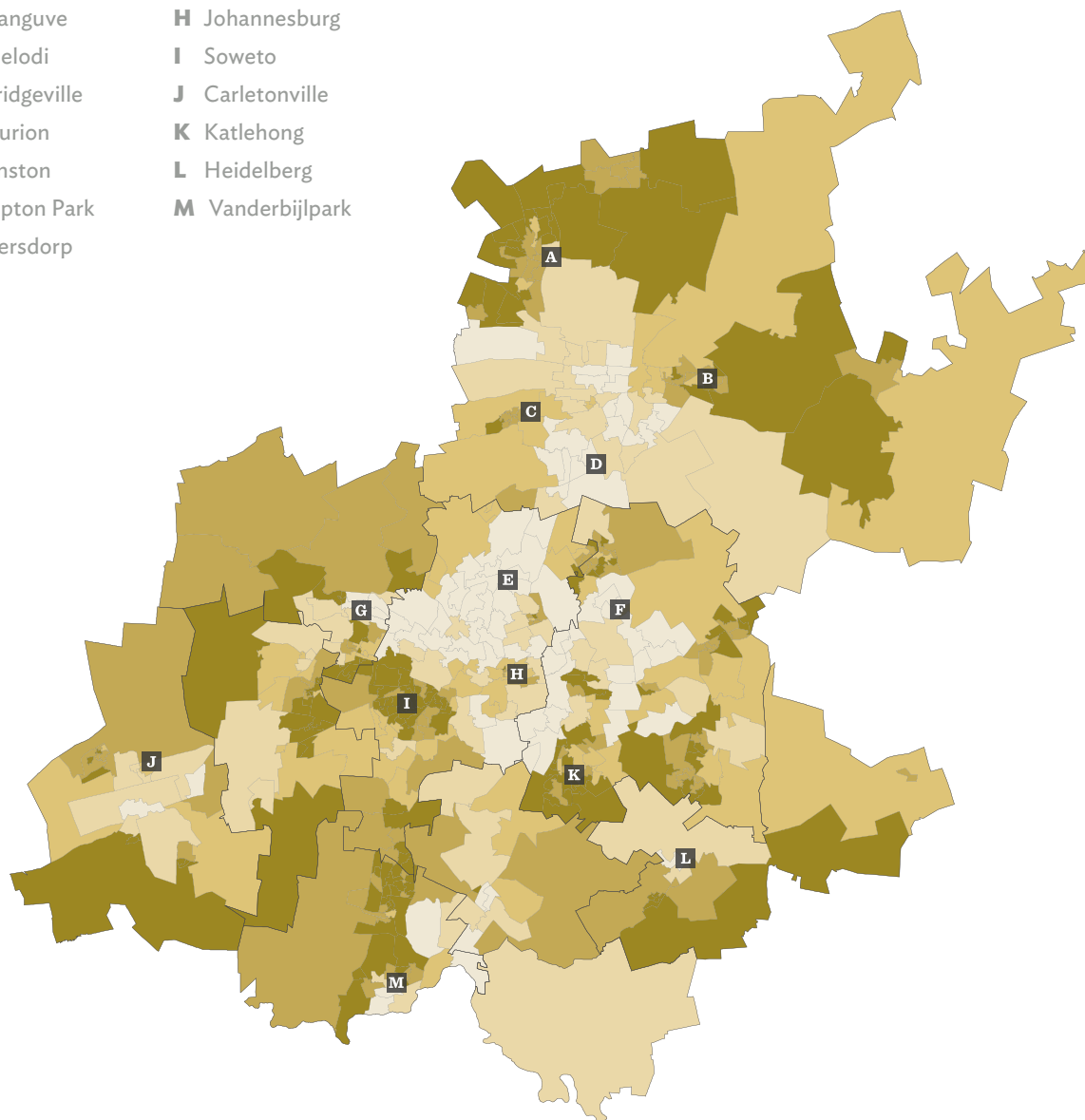


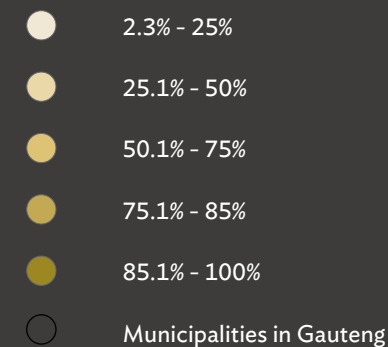


- A** Soshanguve
- B** Mamelodi
- C** Atteridgeville
- D** Centurion
- E** Bryanston
- F** Kempton Park
- G** Krugersdorp
- H** Johannesburg
- I** Soweto
- J** Carletonville
- K** Katlehong
- L** Heidelberg
- M** Vanderbijlpark



Public services: The use of public healthcare facilities

Percentage per ward who usually
used only public healthcare facilities.
(Calculations exclude respondents
who indicated they don't usually
need healthcare)



Author
Christian Hamann, Dr Julia de Kadt

Data Source
GCRO QoL V (2017/18)



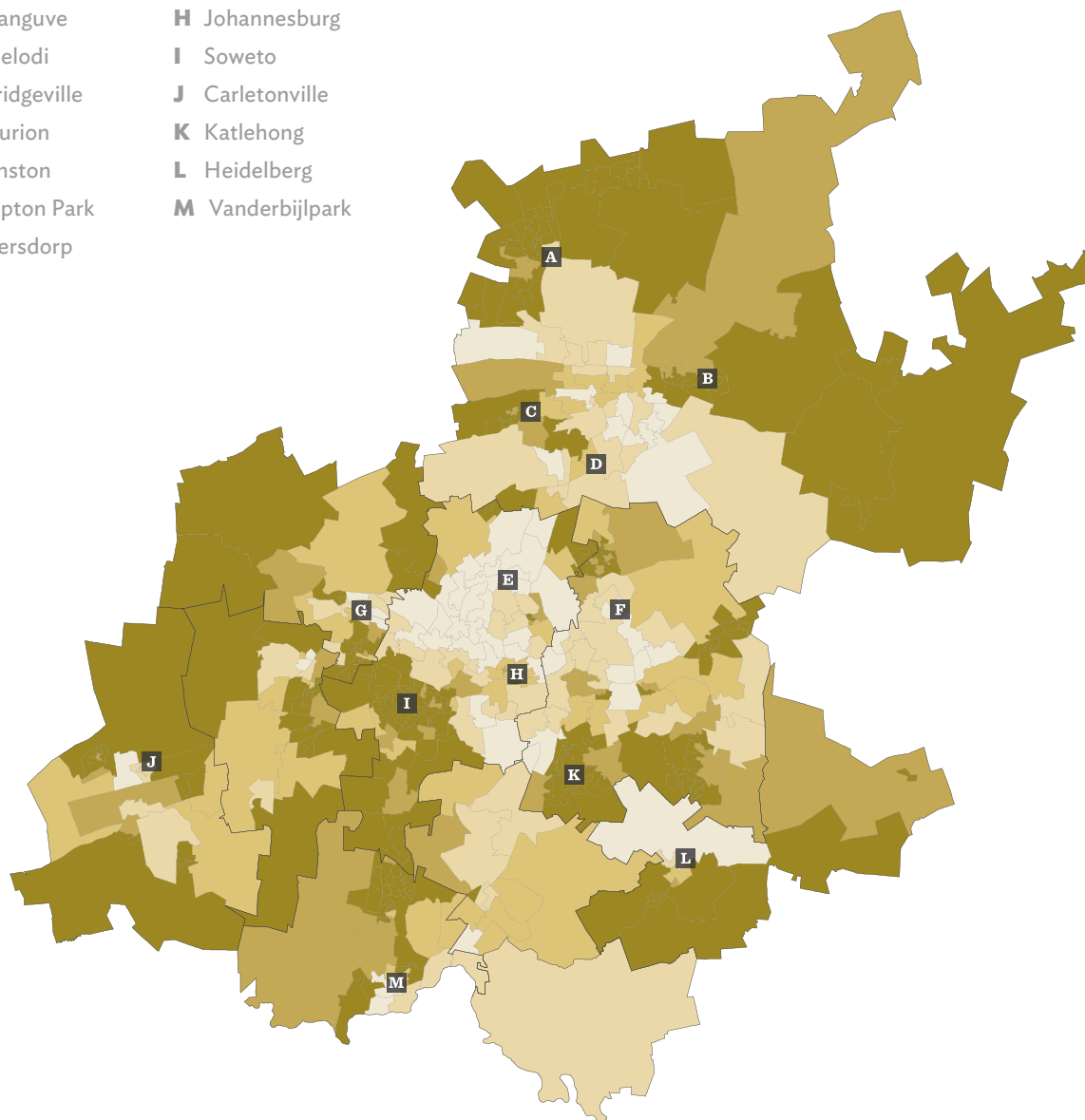
READ MORE

KILOMETRES






- | | |
|-------------------------|-------------------------|
| A Soshanguve | H Johannesburg |
| B Mamelodi | I Soweto |
| C Atteridgeville | J Carletonville |
| D Centurion | K Katlehong |
| E Bryanston | L Heidelberg |
| F Kempton Park | M Vanderbijlpark |
| G Krugersdorp | |



Public services: The use of public schools

**Percentage per ward who sent their
eldest child to a public school**



Author
Christian Hamann, Dr Julia de Kadt

Data Source
GCRO QoL V (2017/18)



READ MORE

