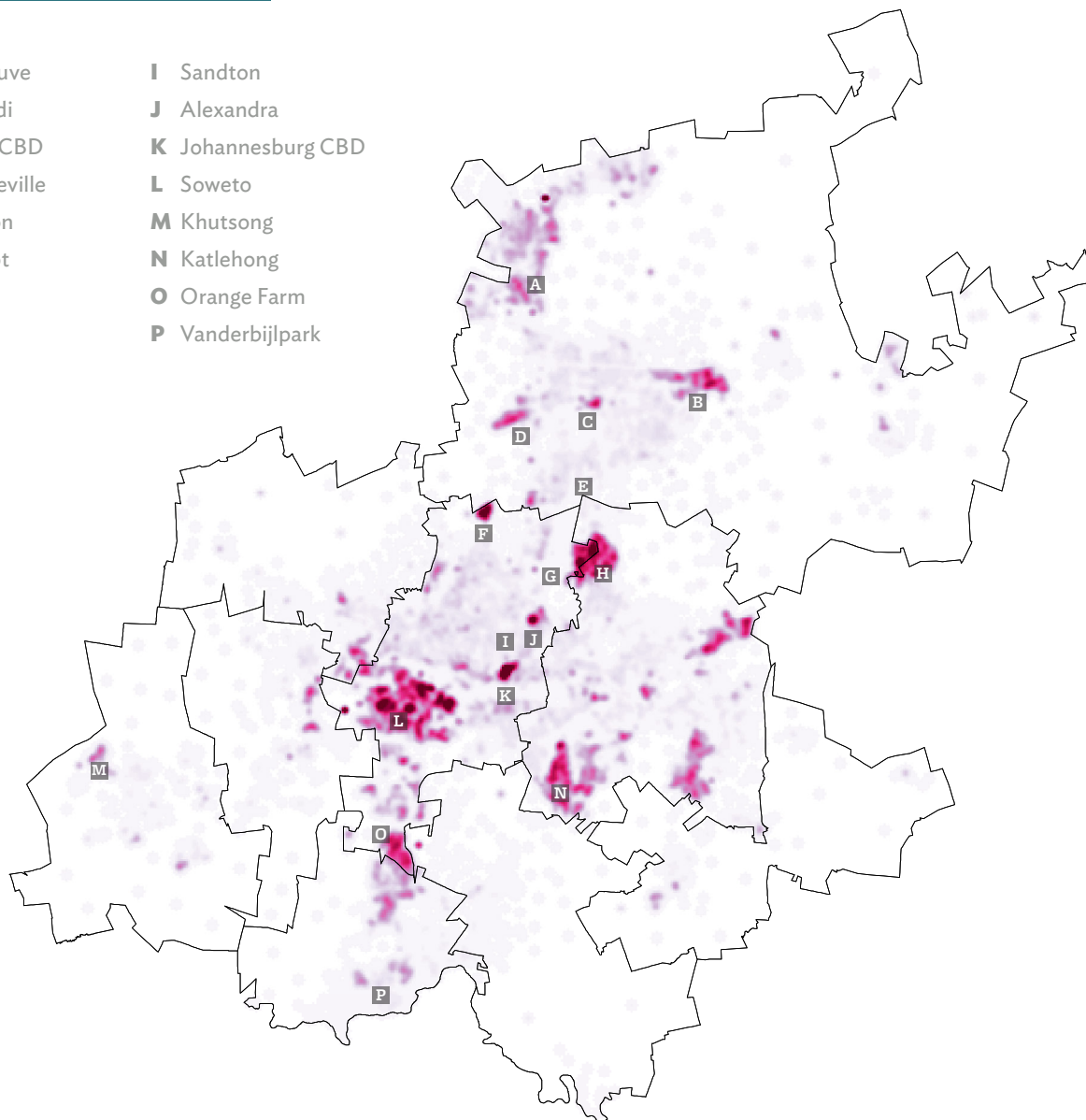




- | | |
|-------------------------|---------------------------|
| A Soshanguve | I Sandton |
| B Mamelodi | J Alexandra |
| C Pretoria CBD | K Johannesburg CBD |
| D Atteridgeville | L Soweto |
| E Centurion | M Khutsong |
| F Diepsloot | N Katlehong |
| G Midrand | O Orange Farm |
| H Tembisa | P Vanderbijlpark |



Concentrations of population: night time



Author
Bonolo Mohulatsi
Data Source(s)
GeoTerraImage (2017)

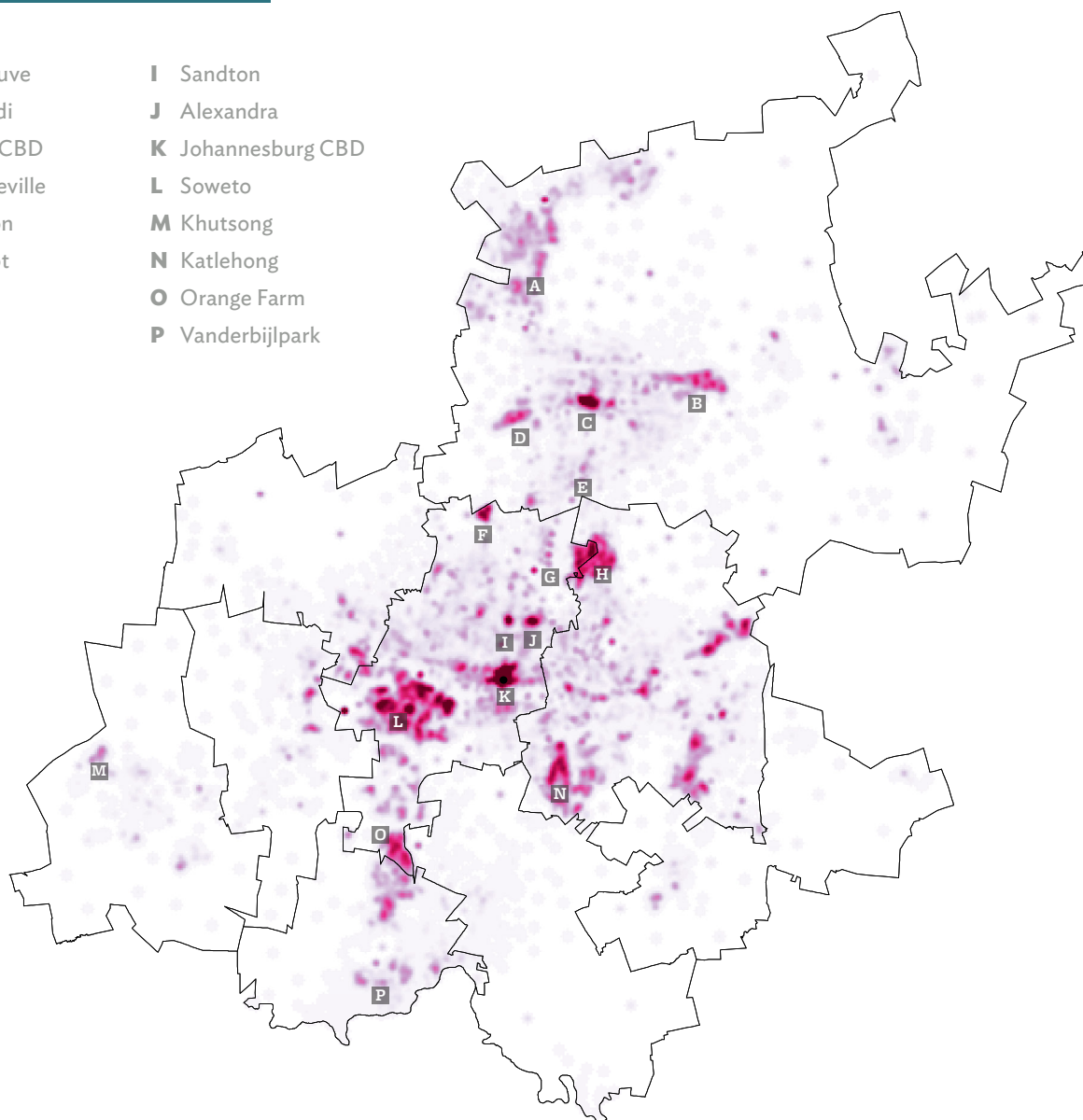


READ MORE

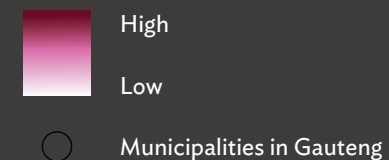




- | | |
|-------------------------|---------------------------|
| A Soshanguve | I Sandton |
| B Mamelodi | J Alexandra |
| C Pretoria CBD | K Johannesburg CBD |
| D Atteridgeville | L Soweto |
| E Centurion | M Khutsong |
| F Diepsloot | N Katlehong |
| G Midrand | O Orange Farm |
| H Tembisa | P Vanderbijlpark |



Concentrations of population: day time



Author
Bonolo Mohulatsi
Data Source(s)
GeoTerraImage (2017)

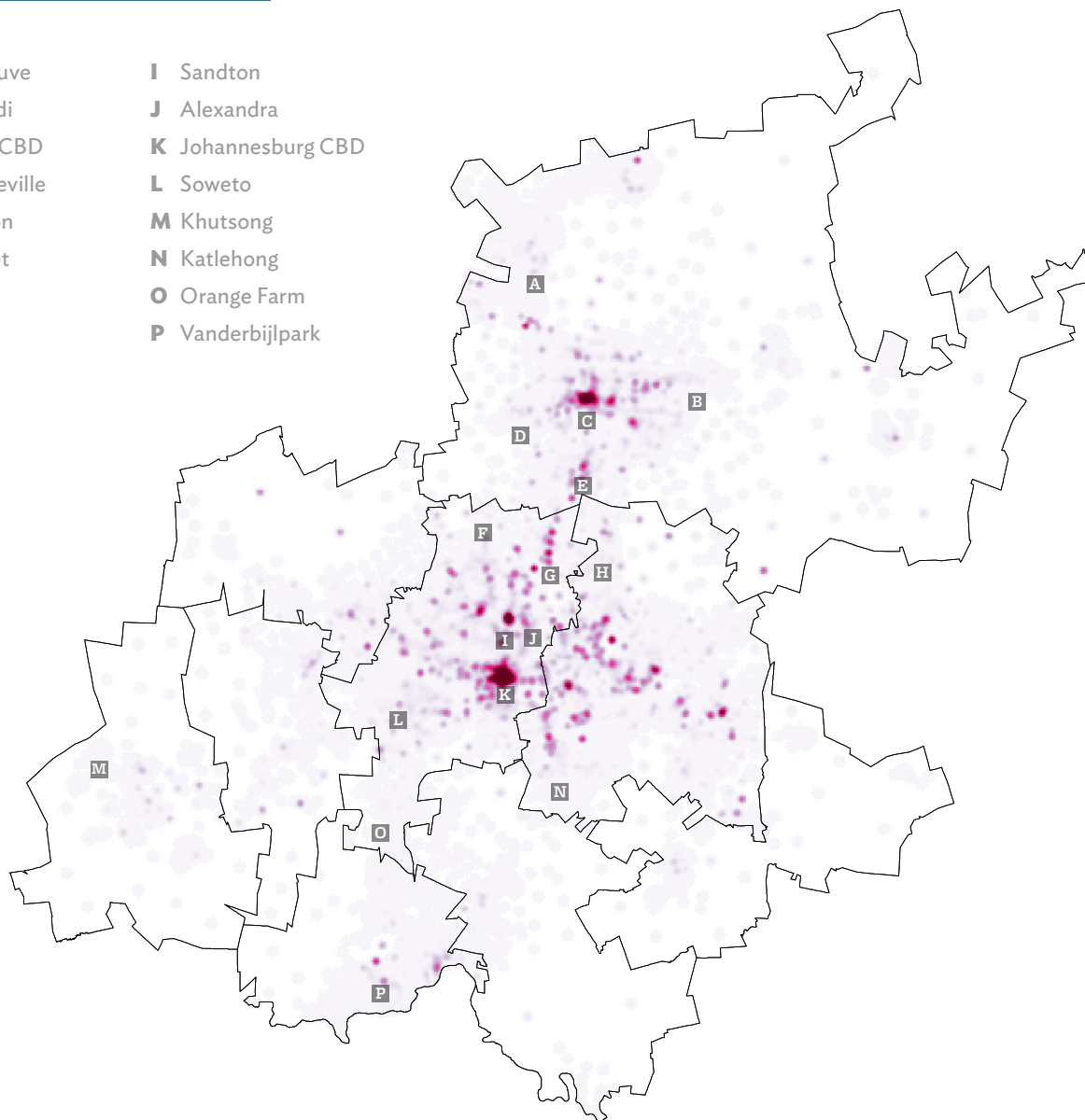


READ MORE





- | | |
|-------------------------|---------------------------|
| A Soshanguve | I Sandton |
| B Mamelodi | J Alexandra |
| C Pretoria CBD | K Johannesburg CBD |
| D Atteridgeville | L Soweto |
| E Centurion | M Khutsong |
| F Diepsloot | N Katlehong |
| G Midrand | O Orange Farm |
| H Tembisa | P Vanderbijlpark |



Concentrations of workers: day time



High

Low



Municipalities in Gauteng

Author

Bonolo Mohulatsi

Data Source(s)

GeoTerraImage (2017)



READ MORE

KILOMETRES

